

# Sustainable Groundwater Management Program

**Ventura County** 



November 15, 2017

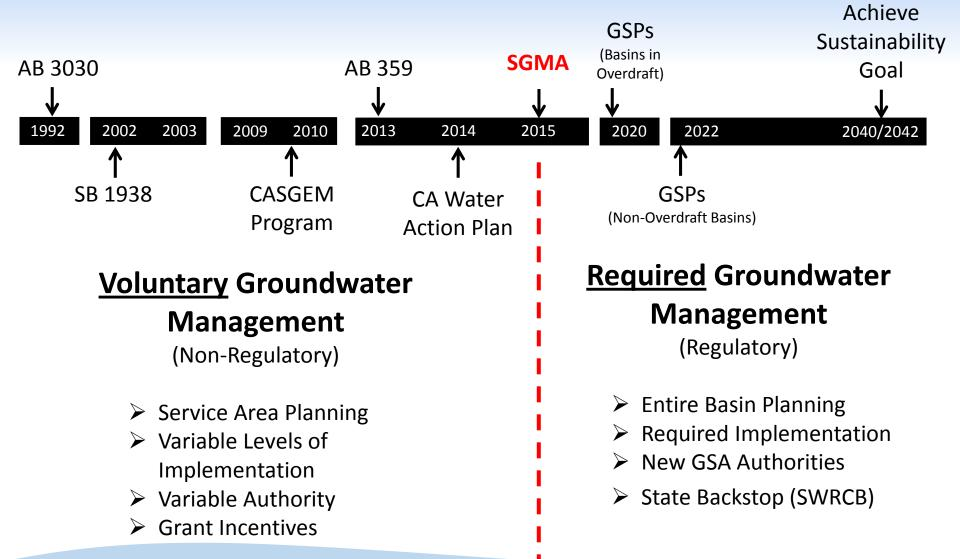
Department of Water Resources

## **Presentation Overview**

- 1. SGMA Overview
- Groundwater Sustainability Agency (GSA) Formation
- 3. Groundwater Sustainability Plan (GSP)
  Requirements
- 4. Planning and Technical Assistance

### **SGMA** Overview

# California's Major Groundwater Milestones



4

# SGMA Overview

### **Local Control**



"A central feature of these bills is the recognition that groundwater management in California is best accomplished locally."

Governor Jerry Brown, September 2014



### **Sustainability**

Avoid Six Undesirable Results





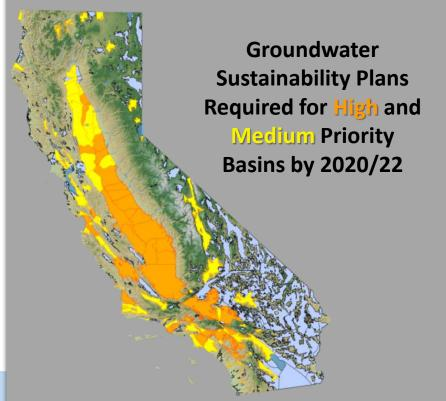






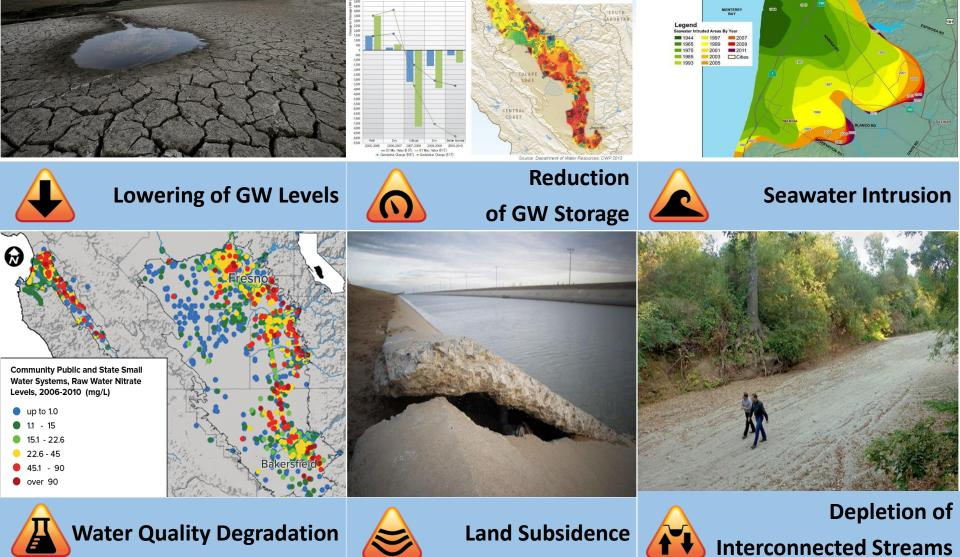


Reduction Seawater Degraded Surface Water Lowering Quality Subsidence GW Levels of Storage Intrusion Depletion



### Achieving Sustainable Yield and Avoidance of Undesirable Results

Historic Seawater Intrusion Map Pressure 180-Foot Aquifer - 500 mg/L Chloride Areas



# Phases to Implement SGMA and Achieve Sustainable Groundwater Management

Phase 1	Phase 2	Phase 3	Phase 4
Realignment of Governance and Areas	Development and Adoption of Groundwater Sustainability Plans (GSPs)	Early Implementing of GSPs thru Water Budgets & Outcome Based Metrics	Sustainable Groundwater Management
(Oct 2014 through 2017)	(2017 to Jan 2020 or 2022)	(Jan 2020 or 2022 plus 5-10 years)	(20 years from 2020 or 2022)

### DWR's Role

"A central feature of SGMA is the recognition that groundwater management in California is best accomplished locally."

Governor Jerry Brown, September 2014



Financial Assistance
- Proposition 1

### **Planning Assistance**

- Facilitation

- GSA/Governance Support

### **Technical Assistance**

- Statewide Datasets, Analysis, and Tools

- Best Management Practices

- Water Available for Replenishment Report

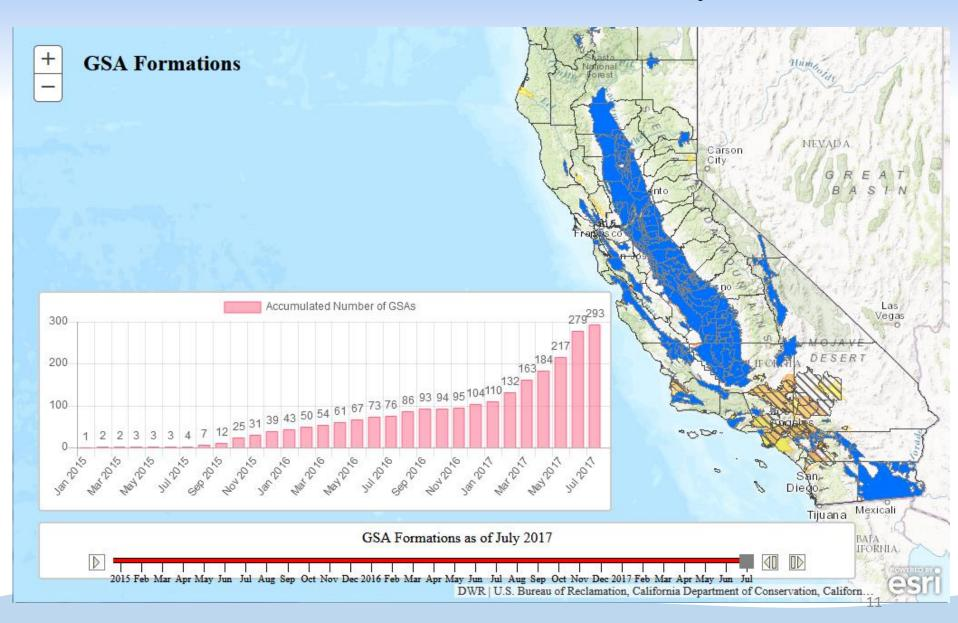
**Evaluation of GSPs** 

Facilitation/Advisory Role

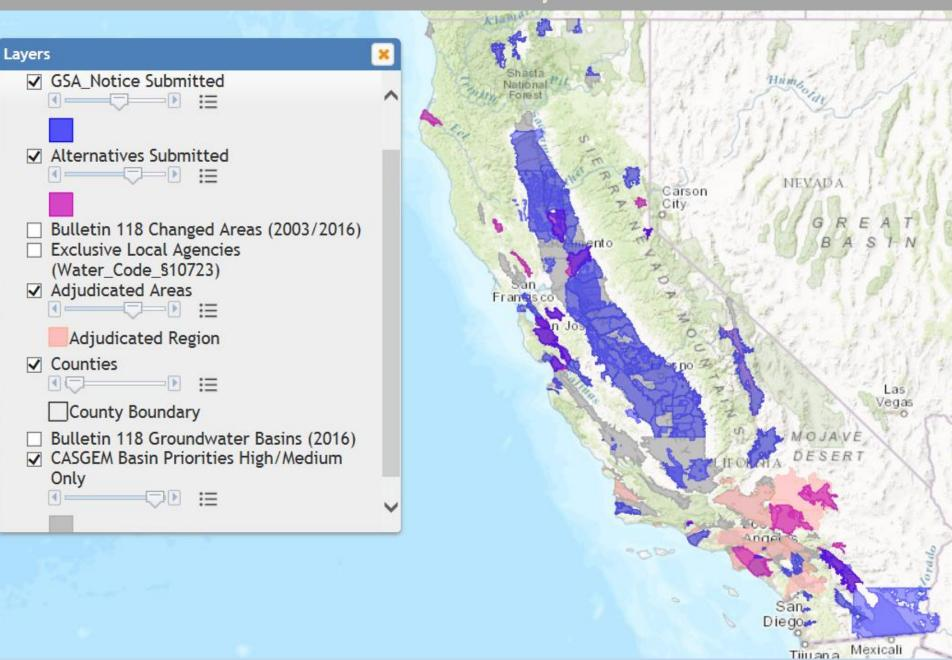
**Evaluation/ Regulatory Role** 

### **GSA Formation**

## **GSA Formation Summary**



### Summary



## **GSP** Requirements

# GSP Requirements = SGMA Statutes + GSP Regulation

(SB 1168 + AB1739 + SB1319 + SB 13)

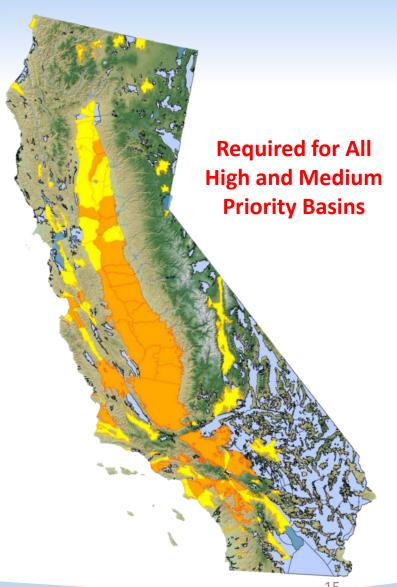
GSP Regulations (§350 – 358.4)





# **GSP** Regulation Articles

- 1. Introductory Provisions
- 2. Definitions
- 3. Technical & Reporting Standards
- 4. Procedures
- 5. Plan Contents
- 6. Department Evaluation & Assessment
- 7. Annual Reports and Periodic Evaluations by the Agency
- 8. Interagency Agreements
- 9. Alternatives



### Article 5. Plan Contents

# 1. Administrative Information

- § 354.4. General Information
- § 354.6. Agency Information
- § 354.8. Description of Plan Area
- § 354.10. Notice & Communication

### 2. Basin Setting

- § 354.14. Hydrogeologic Conceptual Model
- § 354.16. Groundwater Conditions
- § 354.18. Water Budget
- § 354.20. Management Areas

# 3. Sustainable Management Criteria

- § 354.24. Sustainability Goal
- § 354.26. Undesirable Results
- § 354.28. Minimum Thresholds
- § 354.30. Measureable Objectives

### 4. Monitoring Networks

- § 354.34. Monitoring Network
- § 354.36. Representative Monitoring
- § 354.38. Assessment & Improvement
- § 354.40. Reporting Monitoring Data to the Department

# 5. Projects and Management Actions

§ 354.44. Projects & Management Actions

#### **Undesirable Results**

Significant and Unreasonable



Lowering Reduction GW Levels of Storage



n Seawater Je Intrusion



Degraded Quality



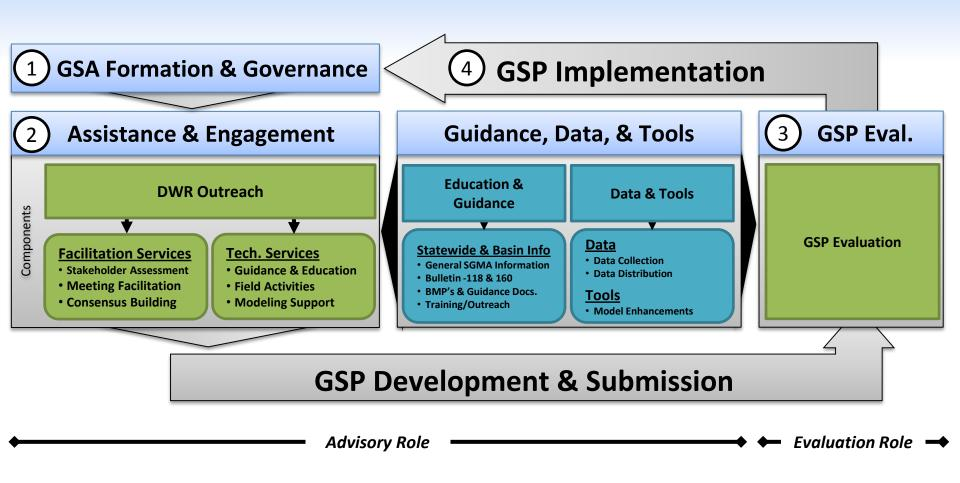
Land Subsidence



Surface Water Depletion

### Planning and Technical Assistance

# SGM Program Implementation

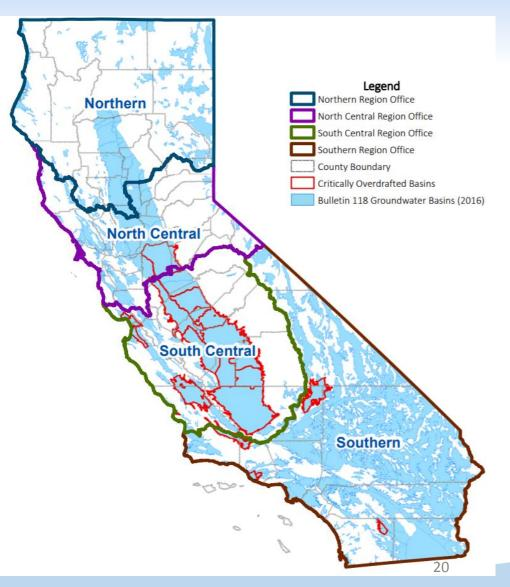


## Assistance & Engagement

- Facilitation Support Services (FSS) -

## Services Offered through DWR funded Professional Facilitators

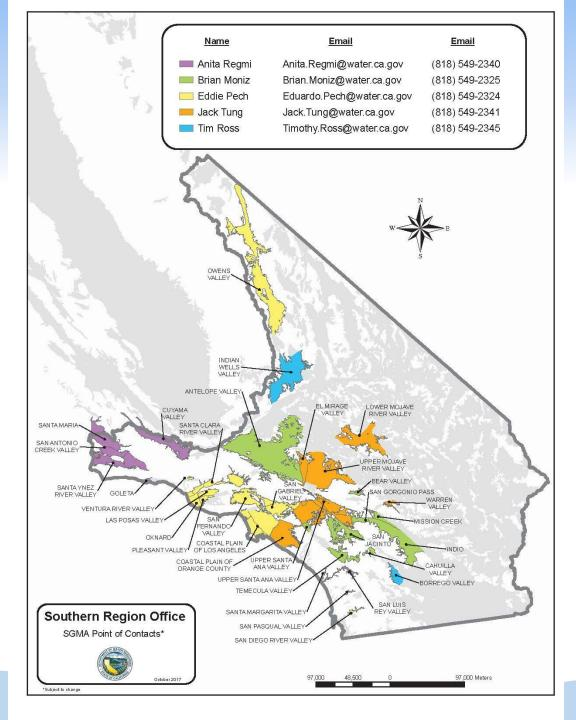
- Stakeholder identification and engagement
- Meeting facilitation
- Interest-based negotiation/consensus building
- Public outreach facilitation



# Assistance and Engagement

# **Engagement – Development of GSPs**

- DWR regional office point of contacts (POCs) by basin
- Basin specific meetings



### **FSS** Resources

#### 1. DWR FSS Website

http://www.water.ca.gov/groundwater/sgm/facilitation\_services.cfm



#### 2. FSS Application Portal

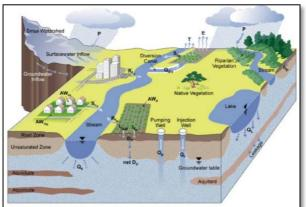
https://www.surveymonkey.com/r/FSS application01

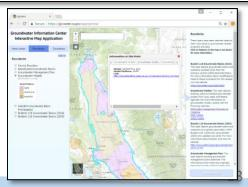
Gro	Department of Water Resources Facilitation Support Services Application undwater Sustainability Plan (GSP) Development	
I. Applicant Bac	skground	
(Questions 1-6	of 17)	
	uestions or assistance with this online application, please contact Simar Dhanota at Simarjit.Dhanota@water.ca.gov or (916) 651-0889.	
* 1) Applicant Infor	Simarjit.Dhanota@water.ca.gov or (916) 651-0889.	
	Simarjit.Dhanota@water.ca.gov or (916) 651-0889.	
* 1) Applicant Infor Applicant Name:	Simarjit.Dhanota@water.ca.gov or (916) 651-0889.	
* 1) Applicant Infor Applicant Name: Point of Contact:	Simarjit.Dhanota@water.ca.gov or (916) 651-0889.	

# Assistance & Engagement - Technical Support Services (TSS) -

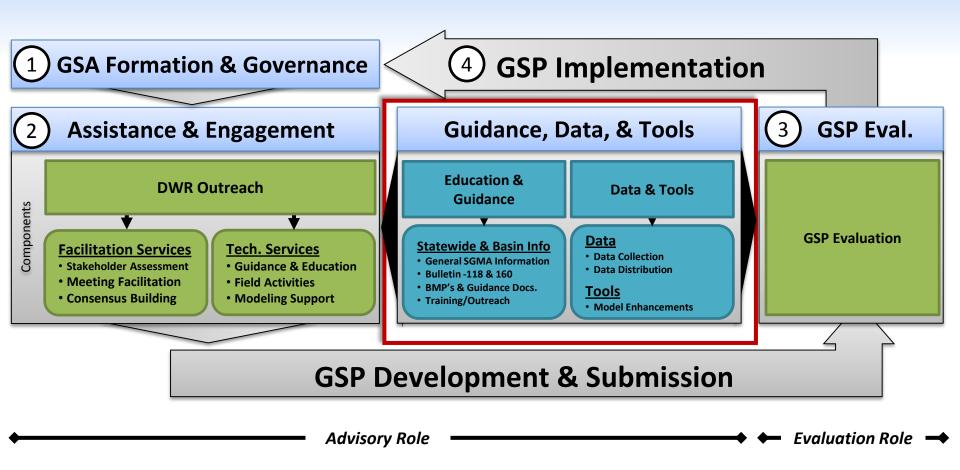
- Guidance and Education
- Field Activities
  - ☐ Groundwater Level Training
  - Well Video Logging
  - ☐ Geophysical Logging
  - ☐ Monitoring Well Installation
- Modeling and Tools
  - Modeling Questions
  - □ Training
    - IWFM and IDC Workshops Sep/Oct 2017
    - http://cwemf.org








# SGM Program Implementation



### **Education and Guidance**

- Statewide & Regional References
  - DWR's SGMA Webpages
  - Bulletin 118
  - Bulletin 160 GW Content
- SGMA References
  - Water Available for Replenishment



### **Best Management Practices**

- BMP 1: Monitoring Protocols, Standards, Sites
- BMP 2: Monitoring Networks and Identification of Data Gaps
- BMP 3: Hydrologic Conceptual Model
- BMP 4: Water Budget
- BMP 5: Modeling
- BMP 6: Sustainable Management Criteria


### **Guidance Documents**

- Preparation Checklist for GSP submittal
- GSP Annotated Outline
- Engagement with Tribal Governments
- Stakeholder Comm. & Engagement

### Future BMP(s) ??

- Water Quality
- Data Management System
- Surface Water/Groundwater Interaction

# Sustainable Management Criteria (SMC) – Draft BMP



- SMC include:
  - Sustainability Goal
  - Undesirable Results
  - Minimum Thresholds
  - Measurable Objectives
- Public Meetings Planned
  - December 11 Bakersfield
  - December 12 Orange Co.
  - December 14 Sacramento
- Public Comment Period Closes January 8, 2018

### **Data and Tools**

# New Data, Tools, and Reports Webpage

- 1. Download Data
- 2. Groundwater Tools
  - 1. Interactive Maps
  - 2. Modeling Tools
- 4. Maps and Reports



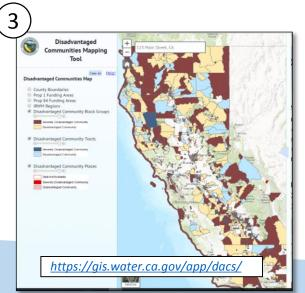
http://www.water.ca.gov/groundwater/sgm/data tools reports.cfm

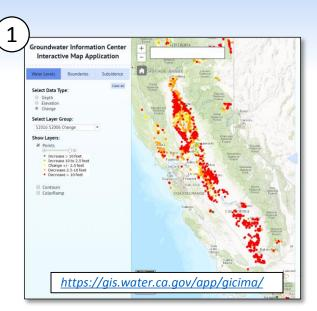
### Data & Tools

### **Tools - Interactive Maps**

- 1. Groundwater Information Center
- 2. Water Management Planning Tool
- 3. Disadvantaged Communities Tool
- 4. Basin Boundary Tool
- ➤ More Tools will be added soon

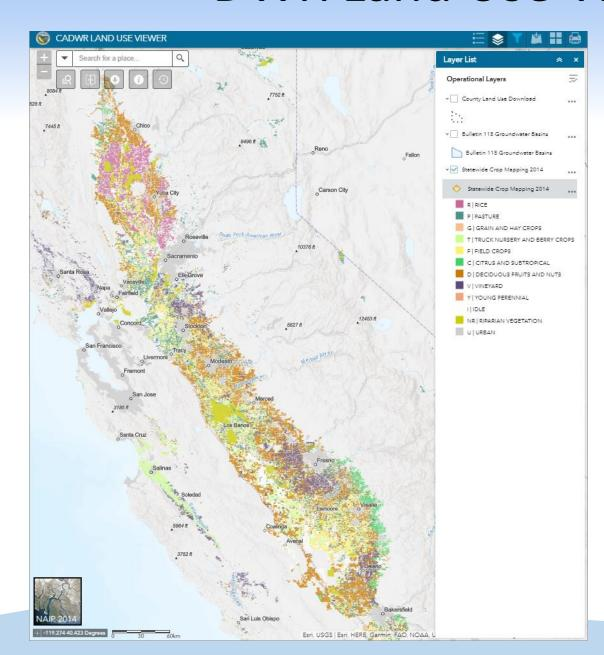








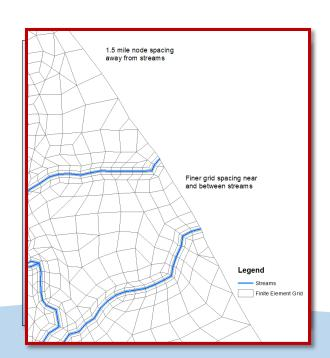
# **DWR Land Use Viewer**

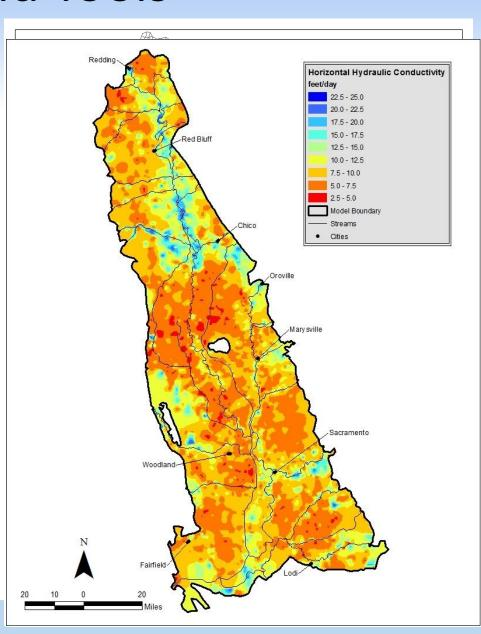


### **Data and Tools**

### Tools – DWR Models

- C2VSim Fine Grid (Q1 2018)
- SVSim (Q1 2018)
- IWFM (Currently Available)





### **SGMA Portal**

http://sgma.water.ca.gov/portal/

- Local agency and stakeholder accessible single interface
- Provides access to submittals under SGMA
- Provides additional opportunity to comment
- Look for future improvements



#### Welcome to DWR's SGMA Portal

This portal allows local agencies, groundwater sustainability agencies (GSAs), and watermasters to submit, modify, and view the information required by the <a href="Sustainable Groundwater Management Act">Sustainable Groundwater Management Act</a> (SGMA), and enables the public and interested stakeholders to view submitted information and provide comments, where applicable. **No login is required for public access**.

- . For local agency, GSA, and watermaster access an account is required.
- . If you have an account, sign in here.
- . If you do not have an account, you can register here
- . If you forgot your passsword, you can recover it here
- Once an account is created in the SGMA Portal, a local agency, GSA, or watermaster will only have access to the information that it has uploaded, as well as
  the information available on the public access site.

The SGMA Portal will coordinate DWR's SGMA responsibilities related to the following topics:

- GSA: Local agencies can submit their GSA Formation Notification and can make changes to that notification in accordance with <u>Water Code §10723 et seq.</u>
   Information will not be posted to the public access site until reviewed for completeness. Additional Information is available on DWR's <u>GSA Website</u>
- GSP: GSAs can coordinate to develop one or more groundwater sustainability plans (GSPs) in a basin and can submit information in accordance with <u>Water Code §10727 et seq.</u> and the <u>GSP Emergency Regulations</u>. Additional Information is available on DWR's <u>GSP Website</u>
- Alternatives: Local agencies or GSAs can submit Alternatives as described in <u>Water Code §10733.6</u>. Additional Information is available on DWR's <u>Alternative</u> <u>Submittal Website</u>
- Adjudicated Areas: The adjudicated areas listed in <u>Water Code §10720.8</u> can access information uploaded on April 1, 2016, and submit annual reports.
   Additional Information is available on DWR's <u>Adjudicated Area Website</u>

If you have questions or comments, please contact the DWR representative identified on the specific SGMA topic. If you have general SGMA questions, please email DWR at <a href="mailto:sgmps@water.ca.gov">sgmps@water.ca.gov</a>.

## SGMA Program – Financial Assistance

Prop 1 Groundwater Grants \$100 Million (First Round Awards)



#### **Status**

- Counties with Stressed Basins
  - March 2016: Awarded \$6.7M to 21 Counties
    - All 21 Counties DACs, at county level geography
  - Agreements executed
  - Work ongoing

# Prop 1 Groundwater Grants \$100 Million (Second Round Proposal Solicitation Package)

- \$86.3 M Available
  - \$10 M for Severely DAC Projects
  - \$76.3 M for developing Groundwater Sustainability Plans
- Tentative Schedule
  - Released proposal solicitation package (PSP) 9/8/2017
  - Final applications due to DWR 11/13/2017 (an extension has been provided to Counties affected by the Santa Rosa Fires)
  - Accept proposals on a continuous basis
  - Early 2018: Initial Awards

- Eligible Applicants
  - Category 1 SDAC Funding (at least \$10 M)
    - Public Agencies
    - Nonprofit Organizations
      - 501.(c)(3) qualified to do business in California
    - Federally recognized Indian Tribes
    - State Indian Tribes listed on NAHC consultation list
    - Public Utilities
    - Mutual Water Companies
  - Category 2 (no more than \$76.3 M)
    - Public Agencies
      - Limiting to GSAs only

### **DWR Contacts & SGMA Resources**

### **DWR Sacramento:**

Trevor Joseph

<u>Trevor.Joseph@water.ca.gov</u>

### **SGMA** Resources

DWR SGMP Website

www.water.ca.gov/groundwater/sgm/index.cfm

Subscribe to DWR SGMP Email List

www.water.ca.gov/groundwater/sgm/subscribe.cfm

GIC Interactive Map (water level & subsidence maps)

www.water.ca.gov/groundwater/MAP APP/index.cfm

SGMA Water Management Planning Tool (boundaries map)

Main Page - <a href="http://www.water.ca.gov/groundwater/sgm/">http://www.water.ca.gov/groundwater/sgm/</a>

**DWR Regional Offices:** 

